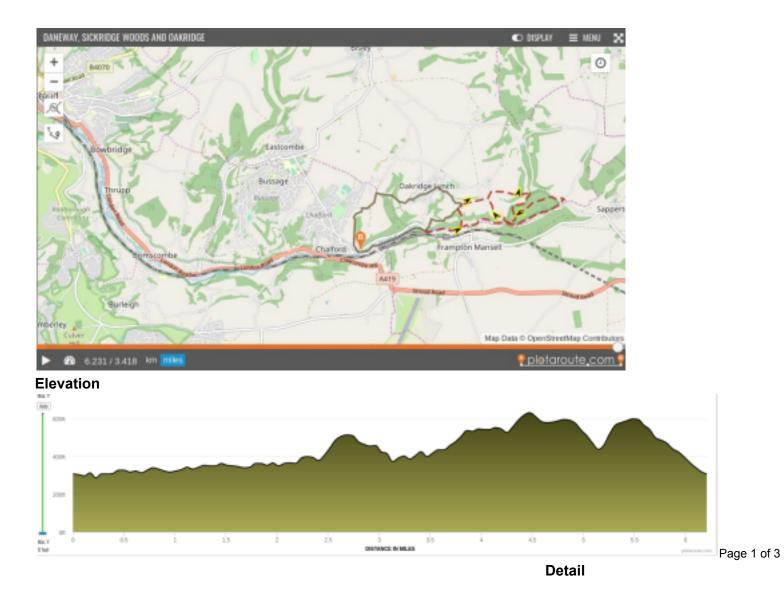
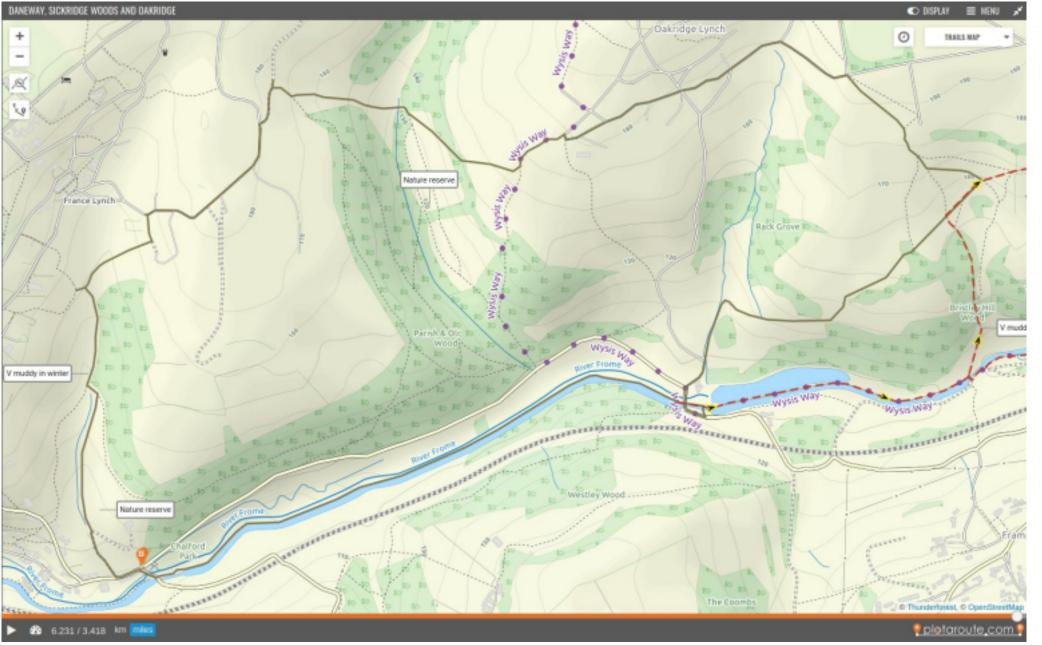
Dane Sicca & Oal

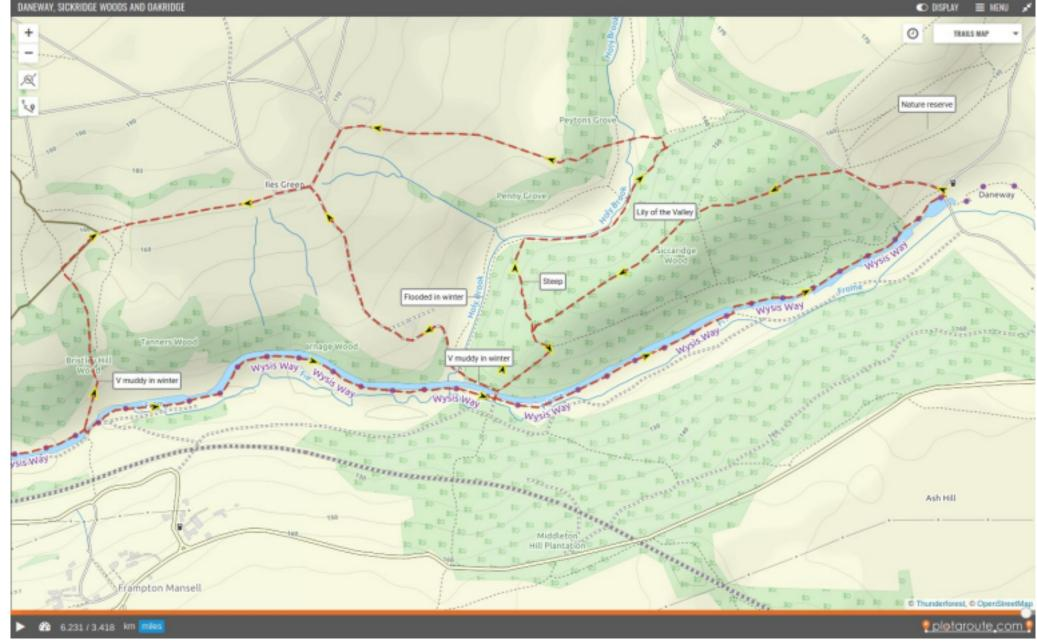
aneway, ccaridge Woods Oakridge			
Length : 6.2 miles with lots of shortcuts	Terrain: paths and tracks		
Scenic: 4/5	Kid-friendly: 3/5	Buggies: not suitable	Ascent: 300m
Canal valley, diverse woods, sheep fields, nature reserves – very varied			
Start: Valley playing fields			
End: At start			
Hazards : several steep climbs and descents, very muddy in places in winter – but can be avoided. Few stiles.			
Animals: few			
Parking: limited parking at the playing fields, alternatively on the A419			

Location





Page 2 of 3



Page 3 of 3